

capitol hill: public space pilots

a guide to testing ideas for public space activation

uw green futures lab schulze+grassov

credits



UW Green Futures Lab University of Washington 242 Gould Hall, Box 355734 Seattle, Washington 98195 206 685 0521 www.greenfutures.washington.edu



Schulze+Grassov ApS Niels Ebbensens Vej 11, st th 1911 Frederiksberg C Copenhagen, Denmark +45 27 646 100 www.schulzeplusgrassov.com

scan design oundation

Scan | Design Foundation 800 5th Avenue, Ste 4000 Seattle, Washington 98104 206 892 2092 www.scandesignfoundation.org

table of contents



INTRODUCTION

introduction why pilots?

THE SITES

4 6

introduction to arcade plaza nagle place seattle central neighbours alle williams place p workshop feed additional prec

authors

Peter Samuels Master of Landscape Architecture, 2020 University of Washington

Lauren Wong Master of Landscape Architecture, 2019 University of Washington

advisor

Louise Grassov Partner Schulze+Grassov ApS Copenhagen, Denmark

acknowledgments

Nancy Rottle Erin Fried Oliver Schulze Mohammed Almahmood Jeppe Jensen Andrea Dynnes Colm O'Sullivan

All photos were taken by the authors except where otherwise noted. Image credits can be found on page 44.





CONCEPT + APPLICATION

sites	8	pilot concept	24
	10	kit of parts	26
	12	application at sites	30
college	14	arcade plaza	32
ey	16	nagle place	34
park	18	seattle central college	36
back	20	neighbours alley	38
edents	22	williams place park	40
		moving forward	42
		image credits	44

introduction

a continuation of public space analysis

is a continuation and companion public spaces that would benefit of *Capitol Hill: Public Spaces* + from additional stewardship. The Public Life. This public space specific spaces highlighted in this analysis visualized public space booklet were chosen based on their data collected in summer 2019 potentials to contribute significantly across Capitol Hill's key corridors to connectivity, wellness, and and spaces, with the objective of environmental resilience in the providing foundational data on the neighborhood—but the interventions public realm built environment to could be implemented in a wider stakeholders for future planning variety of spaces that serve as processes. *Capitol Hill: Public Space* important parts of the public realm. *Pilots* has a similar aim, providing

Capitol Hill: Public Space Pilots ideas to stakeholders for activating



why pilots?

a step-wise approach to activating the public realm

The public spaces highlighted stakeholders, and planners the in this document all can be better places for people, but the process to improve them can be long the pilot, planners and designers and challenging. Along the way, the people who might champion response to those questions, which improvements need to engage with can help justify next steps. Through the potentials of these spaces.

low-cost intermediate step to test ideas for a site. It brings visibility to the importance of the public realm, asking community members, should happen.

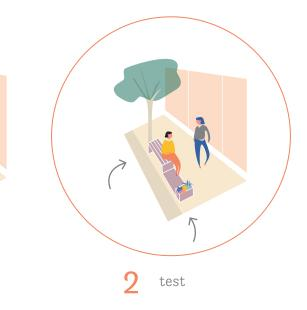
questions, what can and should this public space be? Before and during collect data and feedback in this process, the people who use A pilot project is an effective and the site and the stakeholders who would support changes can better understand what improvements are best suited to the site, and why they



observe



3 re-observe









introduction to sites

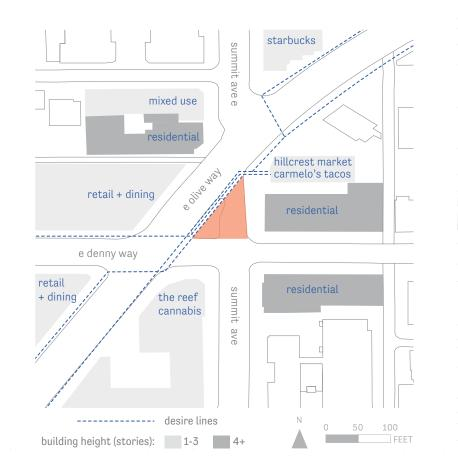
five opportunity areas on capitol hill

document as opportunity areas for invitations to stay and to play. testing pilot ideas are distributed Some are unique to specific sites, throughout Capitol Hill. Varying in such as a lack of pedestrian scale Parks space, a college plaza, an edge most prominent opportunities and

For each site, there are distinct relevant precedent images. challenges and opportunities that space activation through a pilot.

challenges for each site, as well as





arcade plaza

analysis

to Parks project at the intersection car traffic noise. Given the proximity of E Olive Way and E Denny Way. It of restaurants and residents to is surrounded by residential and this site, there is an opportunity to commercial uses, including diverse invest in creating a more active and retail and dining options. In 2018, inviting place for people at all times SDOT hosted a number of events of the year. on site that included food trucks, giant games, and free bike repair. However, Arcade Plaza today Precedents, left to right: Occidental has little evidence of consistent *Square Park (Seattle), Bell Street Park* activation. There are limited seating opportunities without overhead (Brooklyn)

Arcade Plaza is an SDOT Pavement cover, sparse plantings, and high

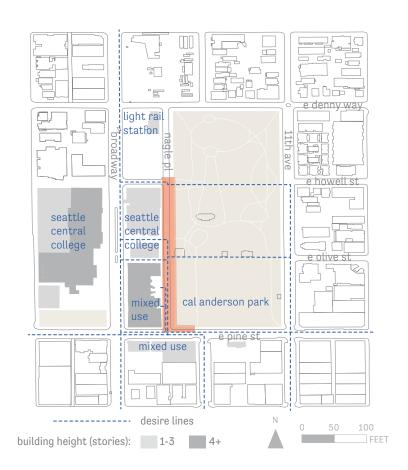
(Seattle), and Pearl Street Triangle











nagle place

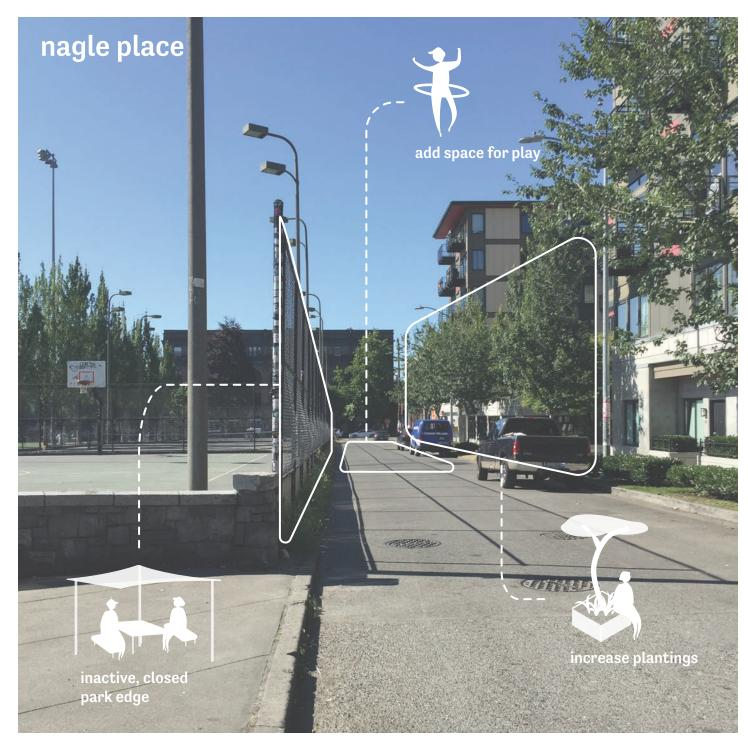
analysis

Nagle Place is a complex public basketball and tennis courts along space, serving both as an important this edge. This is an opportunity area, edge of Cal Anderson Park and as the de facto back door for multi-story take greater priority, softening what buildings that face onto Broadway. The street itself is car oriented, with few opportunities or invitations for pedestrians to spend time.

In many ways Nagle feels like an *Precedents, left to right: Rue Leon* few opportunities to feel connected Angeles), to the activity happening on the (Montreal)

where plants and pedestrians might is currently a long, inactive edge.

alley. It lacks a sidewalk along the *Cladel Skatepark (Paris), Spice Alley* park side of the street, and there are *Hollywood Farmers Market* (Los "Impulse" Installation

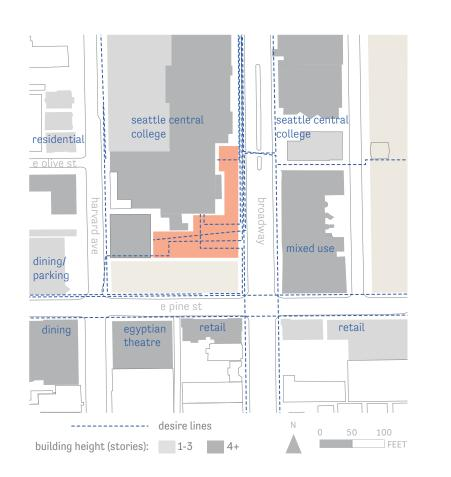












seattle central college

analysis

Seattle Central College is centrally brick hardscape. Creating a more located in Capitol Hill, with a large inviting and dynamic edge, where brick plaza that faces Broadway the campus meets the rest of the and currently serves as the host for community, could expand on current the year-long Capitol Hill Farmers uses and clearly designate this as a Market. Surrounded by diverse commercial and residential uses, as well as bus, light rail, and streetcar infrastructure, this site offers great potential for continued activation. Precedents, left to right: Westlake There are limited comfortable *Park* (*Seattle*), *Harvard University* seating opportunities, a lack of *Plaza* (Boston), Teikyo Heisei University overhead shelter, and dominance of (Tokyo)

place for people to stay.

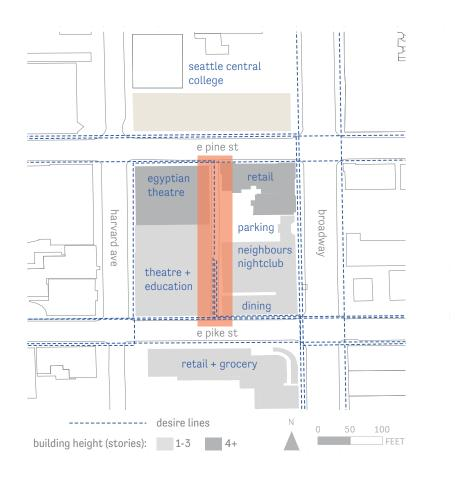












neighbours alley

analysis

Neighbours Alley has high potential that attract pedestrians to the area to become a model for what alley activation might look like on Capitol Neighbours Alley is an intuitive fit for Hill. In evening hours, the back testing alley activation on Capitol entrance for Neighbours Nightclub Hill. draws people into this alley. Despite this activity, it lacks lighting and is an uncomfortable place to linger. The alley also serves the functions of waste pickup and access to parking. Seattle has a storied history of Precedents, left to right: Post Alley

reimagining alleys as spaces for (Seattle), Nord Alley (Seattle), people. Given adjacent businesses *Nihonmachi Alley (Seattle)*

during both daytime and nighttime,

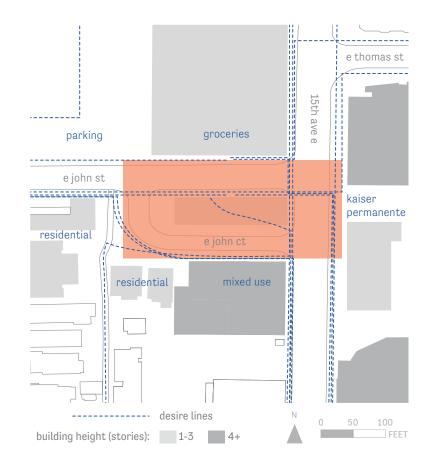













williams place park

analysis

intersection of E John St and 15th and play place for all people could Ave E, an active corner for car, help establish a more welcoming bus, and pedestrian traffic. It is and legible gateway to the 15th surrounded by Kaiser Permanente, Avenue neighborhood and Kaiser apartments, and commercial uses Permanente campus. that range from a dry cleaner to Safeway. A prominent transit stop is located on the E John Ct edge. limited opportunities to stay, and Interactive Sculpture (Minneapolis), and invitations to play. Creating *Pathway* (Boston)

Williams Place Park sits at the a comfortable meeting, resting,

Currently, Williams Place Park has Precedents, left to right: Mimmi also lacks pedestrian-scale lighting The Lawn on D (Boston), Multi-Sensory









add further invitations to stay





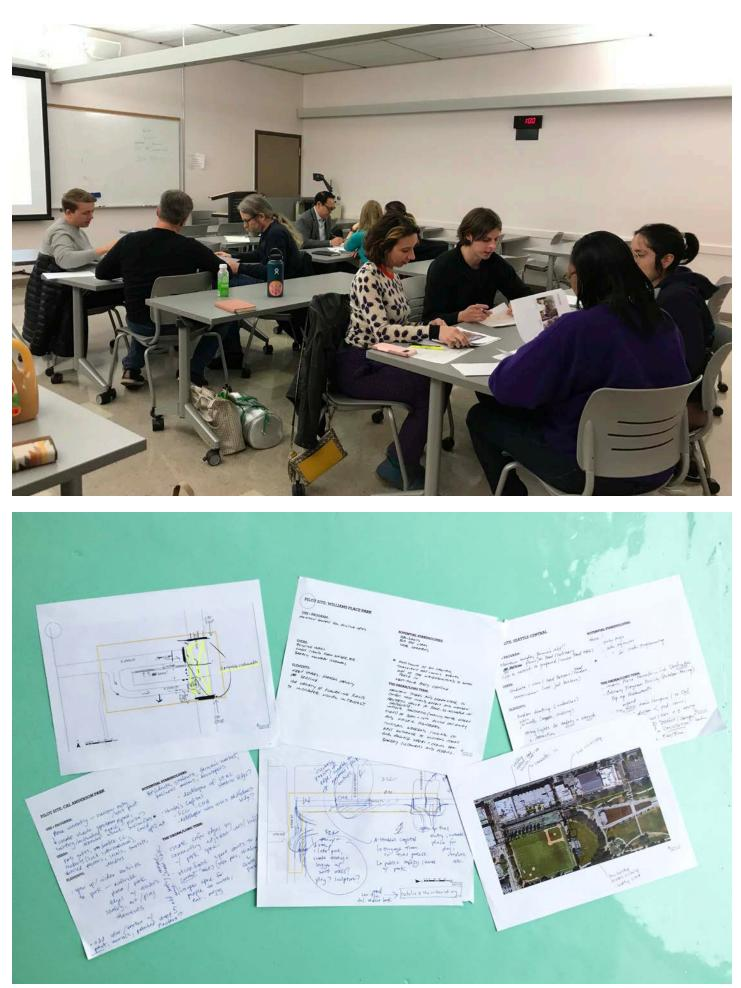
workshop feedback

collecting perspectives

In November 2019, Louise Grassov led a workshop at Seattle Central College to gather feedback from stakeholders who work or live on Capitol Hill. Stakeholders were invited by Community Roots Housing (formerly Capitol Hill Housing) staff. In the main exercise, participants farmer's market at Seattle Central worked in small groups to describe College's plaza. This feedback was a what a pilot might look like at one of critical intermediate point between the sites. They described and mapped existing stakeholders, challenges, potential uses, elements to include in the following chapter.

in a pilot, low budget solutions, and long-term visions.

Feedback varied, but often suggested ways to create senses of destination and safety. Participants also focused on existing activities and stakeholders, such as the analyzing the five sites and designing the pilot concept that is presented





21-23, left to right: Roaming Market (London), The Porch at 30th Street Station (Philadelphia), Berges de Seine (Paris)

additional precedents


inspirational projects and approaches

Additional precedents provide inspirationforplay, seating, feedback, and community sharing elements in the public realm. In row 1, colorful scaffolding and netting structures, illuminated swings, and repurposed pool noodles suggest a sense of play through their bright colors and user responsiveness. In row 2, different seating opportunities expand the concept of public seating beyond the standard park bench. In row 3, various feedback mechanisms are

creative and eye-catching, inviting community members to leave their marks and contribute to collective musings. In row 4, free offerings like food pantries and libraries provide opportunities to give and receive goods.

24-26, left to right: Before I Die Wall (San Francisco), String Survey at Northern Spark festival (Minneapolis), Hollywood Pop (Los Angeles)

27-29, left to right: Little Free Pantry (Concord), Little Free Library (New York City), Sharing Library (Indianapolis)























pilot concept

physical design improvements for public realm activation

All five sites have potential for consistency in form and function physical improvements to their across sites assists with larger spaces. Adding more seating, more neighborhood wayfinding, drawing play, and more plants aims to benefit attention to important pockets all existing and future users of of the public realm that have public space. These design changes been overlooked or underutilized. can bring greater awareness to the Late spring to early summer, importance of the public realm as an approximately April to June, would inviting place for everyone.

nature of pilot projects, we designed and pedestrian scale lighting help a legible kit of parts that could be sustain this pilot in periods of rain assembled at all five sites. This and at night.

be an ideal time for implementation. Given the temporary and flexible The inclusion of overhead shelter



sharing





play

kit of parts

a flexible system

The design of each pilot is relocate, and reuse. informed first by the inclusion of six central programming elements. were chosen for their availability, Each element tests ways the sites scalability, and low cost, while also might be improved, and aims to paying mind to several key aesthetic inspire people to take ownership details. The primary materials are and begin envisioning what these wood, powder-coated scaffold tubes, places might be. The modular design and powder-coated steel sheets. creates consistency across pilot Custom cutouts in steel sheet sites while also allowing for units to elements suggest placemaking while be arranged according to the needs also discouraging theft of movable of each site. Inherent is an ability to items like benches. assemble and disassemble, move,

The materials and their dimensions



sharing



visibility



rest



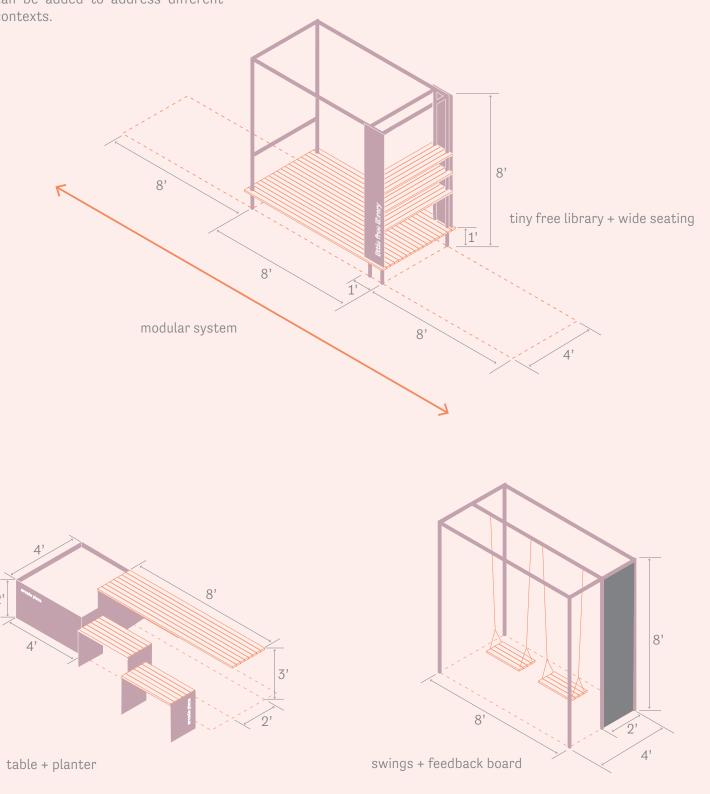
ownership




plantings

base modular system

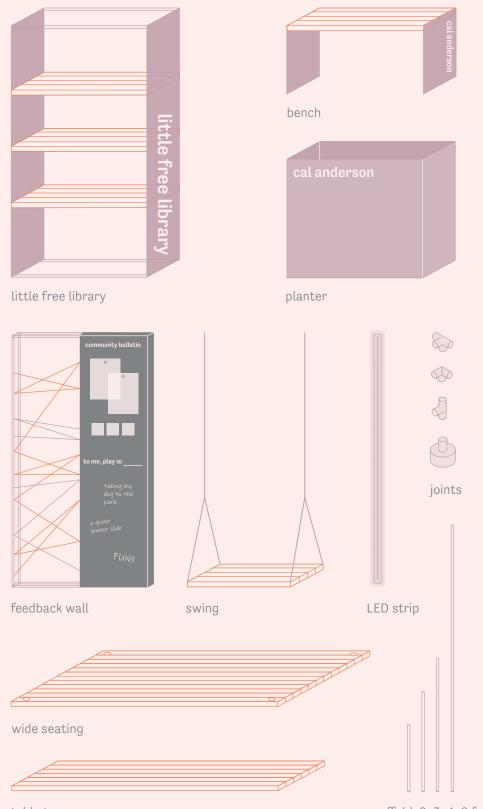
This concept includes a foundational series of three units. Additional units can be added to address different contexts.



kit of parts







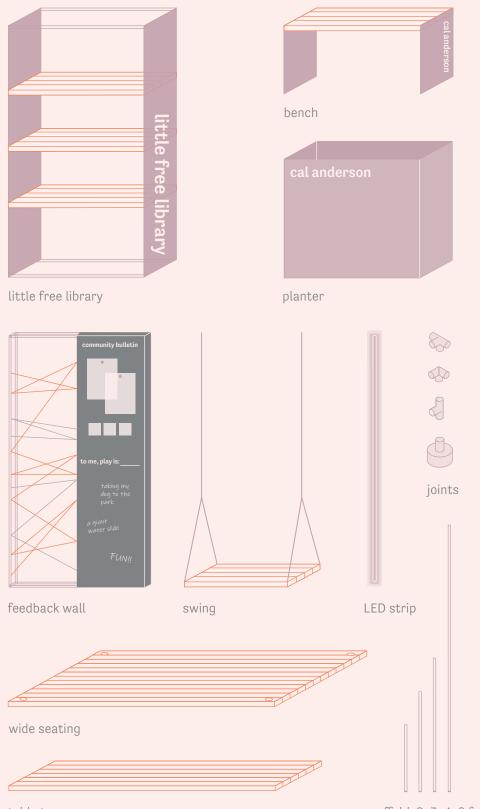


table top

scaffold: 2, 3, 4, 8 feet


application at sites

addressing site specific needs

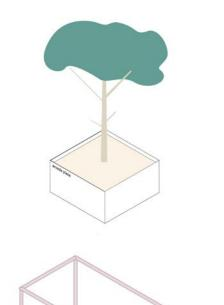
While the five sites share many opportunities and challenges, there may have capital capacity to invest are some specific site needs that in creating and sustaining a pilot merit additional design elements. project. A site that is already bordered by dining options may benefit from more seating modules, while a site at a prominent park may be enhanced by more play modules. For each site, activating the site. Some preferred we build upon the base kit of parts— options are within the right of way; planter, seating, library, swing and suggest additional modules entities would be needed to help relevant to the context. Users and stakeholders are identified, where

stakeholders are seen as users who

Each site details two options for pilot placement. The preferred option suggests what could be most successful in inviting passersby and collaboration with SDOT and other shift the priority from cars to people.







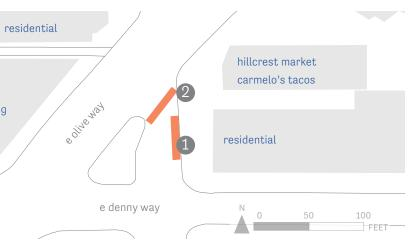
Both preferred locations at Arcade Plaza allow for tie-in to adjacent dining establishments, including Carmelo's Tacos. The first location is along the eastern edge of the site, away from car traffic and nearer existing trees, while the second location is sited nearer pedestrian traffic and the taco restaurant.

Unique Site Elements

An additional table responds to the site's high potential to serve as a gathering place for dining and meeting throughout the day. The lack of street trees at this site informs the choice to include a tree in the pilot unit.


Arcade Plaza Users

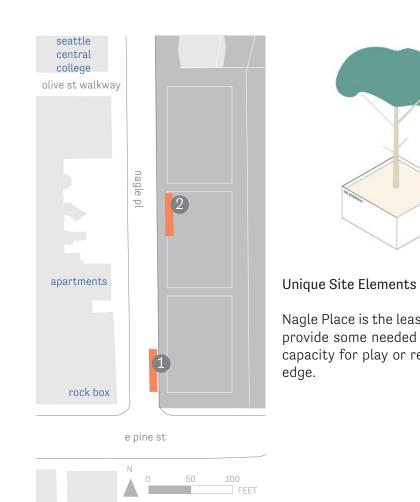




Preferred + Secondary Locations

retail + dining



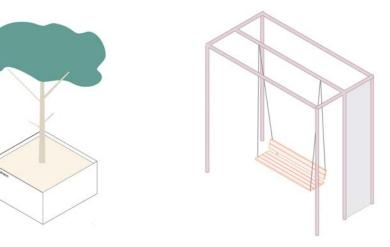


Preferred + Secondary Locations

The preferred location for this pilot is near the corner of Nagle and Pine, given the proximity of pedestrians on Pine and high use of adjacent tennis courts. This may require temporary closure of the southern portion of Nagle, but could increase activation of an important edge of the park. The second potential location is on the tennis courts.

Nagle Place Users





Nagle Place is the least vegetated edge of Cal Anderson; adding a tree could provide some needed texture and shade. An additional swing adds greater capacity for play or rest, as there are few opportunities to stay along this

seattle central college



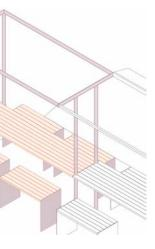
seattle central college 2 broadway e pine st

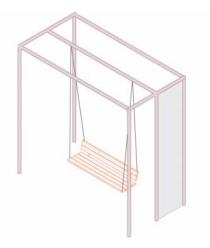
Preferred + Secondary Locations

The central plaza has high potential to be a destination public gathering space. The preferred location draws people into the heart of the plaza, while the second choice location activates the wide sidewalk between the campus' two main entrances and can tie in with farmers market booths.

Seattle Central Users







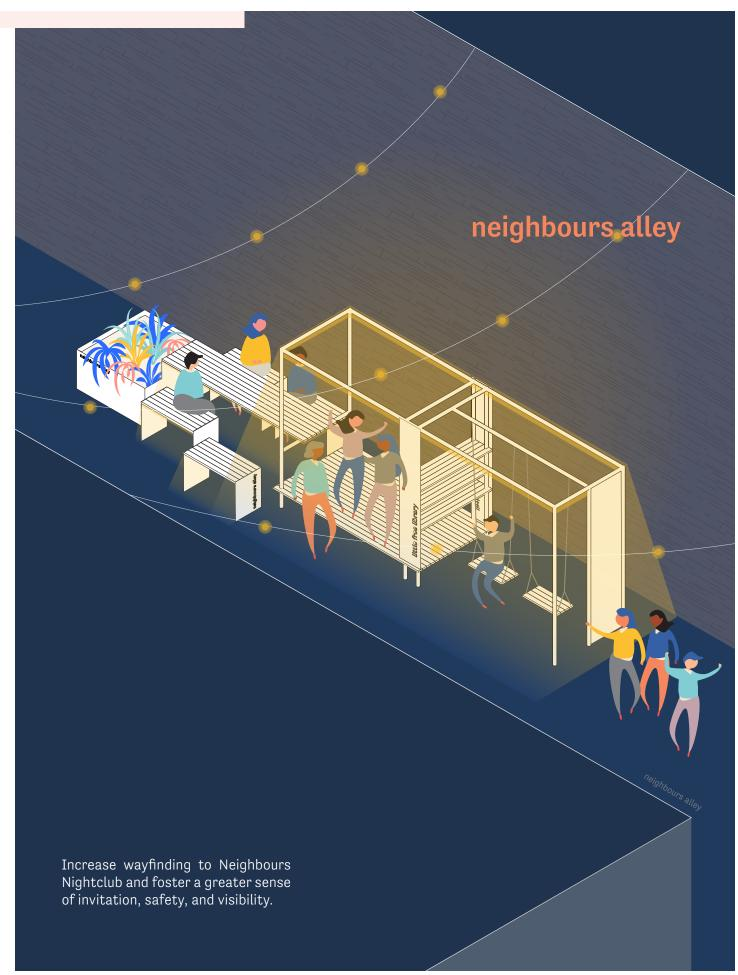
Unique Site Elements

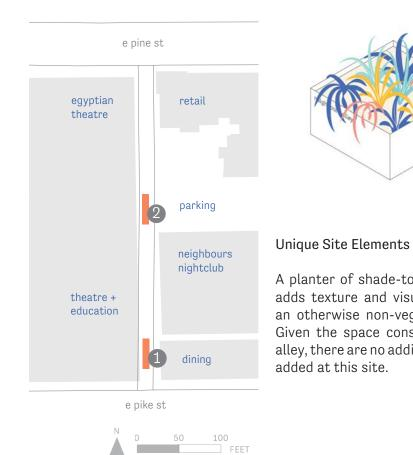
The pilot at Seattle Central responds to the plaza's large scale and highly varied user groups by adding play elements and additional seating. The addition of a tree in the planter unit suggests what additional trees might add to the hardscape dominated plaza area.



seattle central college SDOT SDOT Sbusiness owners

Seattle Central Stakeholders



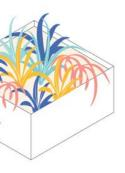


Preferred + Secondary Locations

The preferred location is near the corner of Neighbours Alley and Pike, given the high volume of commercial activity on Pike. The second location is adjacent to Neighbours Nightclub, serving as a welcoming wayfinding installation. Both these locations may require temporary partial closure of the alley or temporary rerouting of garbage pickup.


Neighbours Alley Users




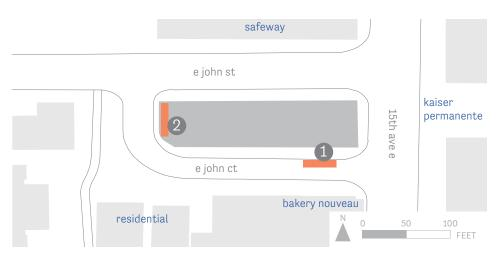


A planter of shade-tolerant species adds texture and visual interest to an otherwise non-vegetated space. Given the space constraints of the alley, there are no additional modules

Neighbours Alley Stakeholders







The preferred location requires temporary closure of part of East John Court adjacent to the park's main pathway, 15th Avenue, and Bakery Nouveau, an ideal lunch break location for area users like Kaiser employees. The secondary location places the pilot within the park's western edge, which is currently an open lawn lacking activating elements.


Unique Site Elements

An additional table provides needed outdoor dining and resting space for the area. The planter responds to the high presence of trees, but low presence of shrubs and other plantings at Williams Place.

Williams Place Park Users



Preferred + Secondary Locations



moving forward

supporting a public realm for all

spaces is a long one, and it requires just some, but all, community consistent public engagement, members. Better designed public capital investment, and support space, in tandem with good planning, for the champions of those spaces. can help discourage physical Pilots are small steps in that process and cultural displacement, while that enable stakeholders to engage also meeting multiple goals of community visions and concerns increased connectivity, wellness, around these public spaces, and and environmental resilience. subsequently use data to leverage Moving forward, our hope is that further funding in order to realize stakeholders pursue pilots in high those visions.

this document are oriented toward communities in which they are collecting data about how public embedded.

The process to improve public spaces can ultimately serve not potential spaces, keeping mindful of The pilot projects proposed in their values and serving the different



image credits

chapter 1: introduction

1 Urban Land Institute

chapter 2: the sites

arcade plaza

- 2 https://www.seattle.gov/parks/find/parks/occidental-square
- 3 MIG|SVR Design
- 4 https://commons.wikimedia.org/wiki/File:Pearl_Street_Triangle_in_DUMBO.jpg

nagle place

- 5 https://www.skatein.com/skateparks/france/paris-france/rue-leon-cladel-alley-skatepark/
- 6 http://allspicecafe.com/blog/events/spice-alley-at-the-hollywood-farmers-market/
- 7 https://www.thisiscolossal.com/2015/12/impulse-light-seesaws-montreal/

seattle central

- 8 https://www.picfair.com/pics/07469875-macy-s-and-cafe-in-westlake-park-on-a-sunnyday-downtown-seattle
- 9 https://www.asla.org/Guide/Site.aspx?id=40957
- 10 https://land8.com/reinterpreting-nature-in-design-teikyo-heisei-university-nakano-campus/

neighbours alley

- 11 https://www.capitolhillseattle.com/2018/12/chs-pics-neighbours-alley-celebration-and-chspics-pledge-drive/
- 12 https://www.trover.com/d/1Mklx-post-alley-seattle-washington
- 13 Alliance for Pioneer Square
- 14 Purple Gate Design

williams place park

- 15 http://www.startribune.com/go-ahead-vote-on-some-public-art/244357451/
- 16 https://www.signatureboston.com/lawn-on-d/community-activities/open-lawn games
- 17 https://uneven-growth.moma.org/post/113958744383/the-multi-sensory-pathway-focuseson-raising

additional precedents

- 18 https://www.designboom.com/design/city-yeast-basurama-swings-park-re-createtaipei-04-12-2016/
- 19 https://raiviobumann.com/
- 20 https://www.mas.la/rio-vistas
- 21 https://www.dezeen.com/2013/05/31/roaming-market-by-aberrant-architecture/
- 22 https://www.artplaceamerica.org/funded-projects/porch-30th-street-station
- 23 https://www.urbangardensweb.com/2013/08/12/floating-gardens-giant-chalkboards-andclimbing-walls-on-banks-of-seine-in-paris/
- 24 https://beforeidieproject.com/wall/san-francisco-california/
- 25 https://mcadsustainabledesign.com/string-survey-northern-spark/
- 26 https://www.mas.la/hollywood
- 27 https://www.independenttribune.com/news/little-free-pantry-offers-food-for-those-inneed/article_eae7708c-343f-11e8-b10a-5ba0aaae253b.html
- 28 https://www.citylab.com/design/2013/05/worlds-tiniest-library-pops-new-york-city/5742/
- 29 https://www.thisiscolossal.com/2015/10/public-collection-libraries/

"As we create cities of the futu be at the forefront of design."

-Louise Grassov

"As we create cities of the future, the human experience should always